Planning and Urban Design Review for Developments at Kai Tak Runway Tip – Feasibility Study

Harbourfront Commission

Task Force on Kai Tak Harbourfront Development 3 September 2020

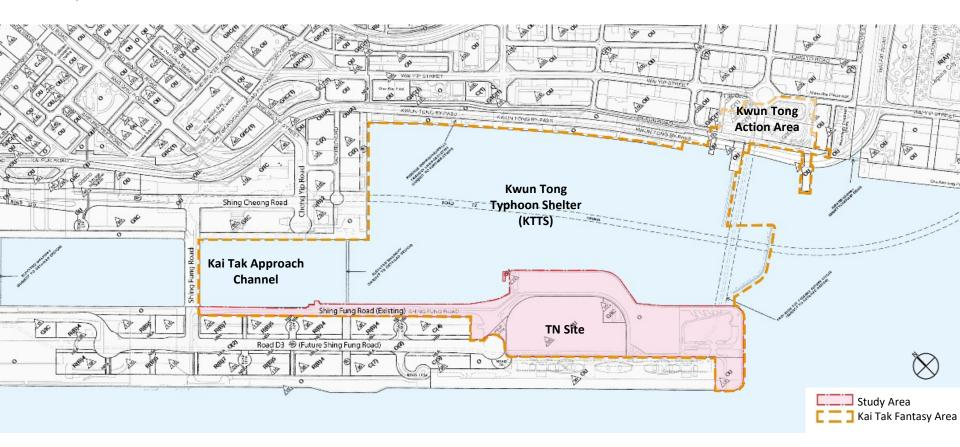






Background and Purpose of the Study

- To review the planning, urban design and development proposals for the Kai Tak Runway Tip (KTRT)
 Area covering mainly existing / planned open spaces and the Tourism Node (TN) Site
- To formulate a design and development scheme for KTRT to guide future development and implementation



Planning Objectives and Design Principles

- Create a unique and holistic destination
- Harmonise and integrate various components of KTRT developments












Inclusive place for all



Connectivity, Branding, Design, Diversity





Harbourfront Planning Principles

Preserving Victoria Harbour

- no harbour reclamation
- o facilities to support water recreation activities

Stakeholder Engagement

 TPB, LDAC, relevant DCs and other stakeholders consulted with general support

Sustainable Development

existing and future economic, social,
 environmental and recreational needs of locals and
 visitors considered and with appropriate balance

Integrated Planning

- a balanced land use mix
- o integrate and synergize with the surroundings

Vibrant and Accessible Harbour

- transport facilities to improve accessibility
- integrated harbourfront open spaces
- opportunities for water-land interactions
- o aviation-theme to create a destination

Proactive Harbour Enhancement and Public Enjoyment

- riverscape to strengthen interrelationship between developments and water body
- flexible open spaces to create a dynamic and diverse public realm for all



Master Layout Plan

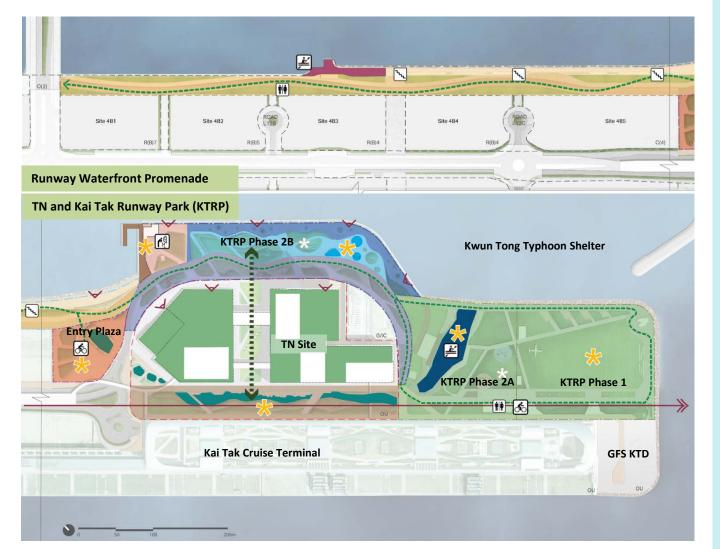
- Incorporation of KTF Design Merits
 - Healthy City Concept
 - Create destination
 - Strong water theme
 - Indoor-outdoor integration
 - Extensive greening layers
- Integration among Various Components
 Including TN, Kai Tak Runway Park (KTRP),
 Kai Tak Cruise Terminal, etc.



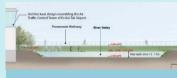


Overall Planning and Design Framework

- Connectivity
- Healthy City Concept
- Enhanced Waterfront
- Aviation Theme
- Kai Tak Development Branding and Design Concepts
- Urban Design Considerations







River Valley



KTRP Phase 2B – Interactive Water Play Area



45m Setback Area – Internal Water Channel

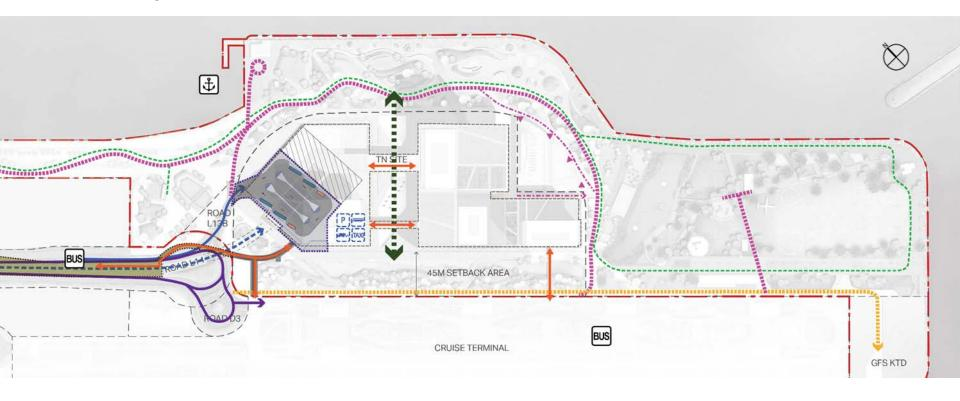


KTRP Phases 1 and 2A – Aviation Themed Park



"GreenWay"

Connectivity



Vehicular Access

- Future Road D3 Major Vehicular Access
- **--→** Basement Vehicular Access
- At-grade Vehicular Access to at-grade PTI

- Proposed EVA and
 Authorised Vehicular Access
- Existing EVA and Authorised Vehicular Access

Pedestrian Network

- Elevated Pedestrian Connections
- Major At-grade Connection across TN site
- ---- Proposed "GreenWay"

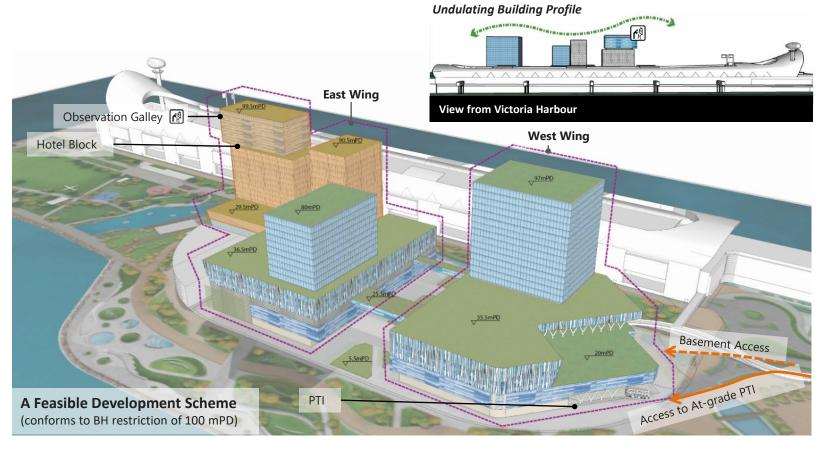
TN Development

OZP Control:

- max. total GFA of 229 400 m²;
- max. building height (BH) of 100 mPD (minor relaxation on application to TPB); and
- a building/structure incorporating public observation gallery (relaxation of the BH restriction on application to TPB)

Land Use Mix	% of Total GFA
Hotel	15% – 20%
E&L (including public observation gallery with a minimum GFA of 2 000m ²)	15% – 20%
Retail	30%
Office	20% - 30%
Public Transport Facilities	about 10%
Total	100% (229 400 m²)

Requirements to be stipulated in Development Brief and Land Lease



TN Development – Public Transport Facilities

At-grade PTI

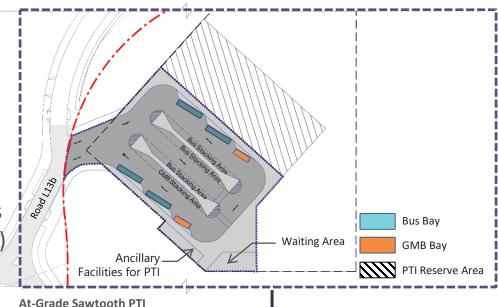
- Bus bays, GMB bays (about 5 050 m²)
- PTI Reserve Area (about 2 400 m²)

Other Public Transport Facilities at Basement Levels

- Coach spaces: 53 nos.
 (Including coach pick up/set down spaces 15 nos. and coach parking spaces 38 nos.)
- Public car parking spaces: 100 nos.
- Taxi stands and general vehicle stands

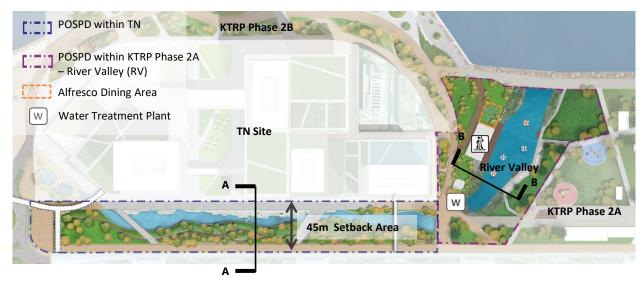
Ancillary Transport Facilities

In accordance with the HKPSG, 50% of Goods Vehicles L/UL to be shared with nighttime public coach parking



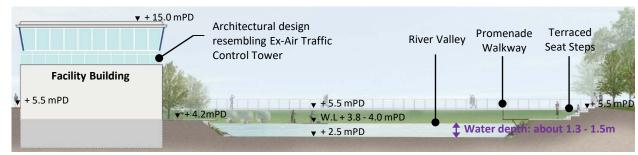


POSPD: "River Valley" and 45m Setback Area





Section A - 45m Setback Area



Section B - River Valley

!

Facility Building

Water recreation & F&B facilities



Facility Building resembling Ex-Air Traffic Control
Tower



Aldis Lamp and Control Panel of the ex-Air Traffic Control Tower could be exhibited in the building

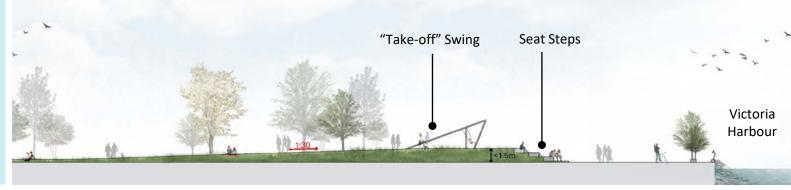


Possible water recreation activities and F&B at RV

Landscape Master Plan – KTRP Phases 1 and 2A







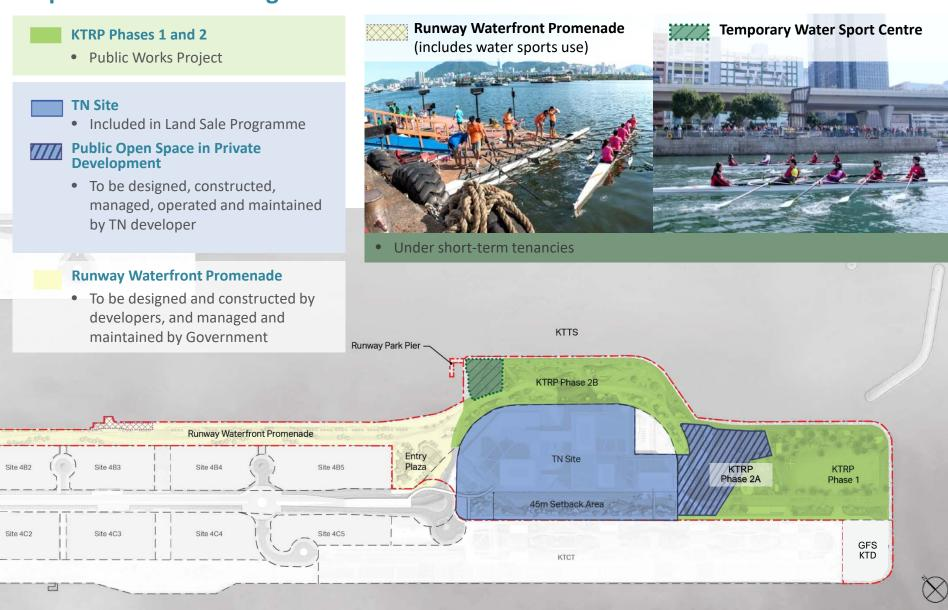
Section A: "Take-off" Lawn

Landscape Master Plan – KTRP Phase 2B



Perspective - KTRP Phase 2B

Implementation Arrangement



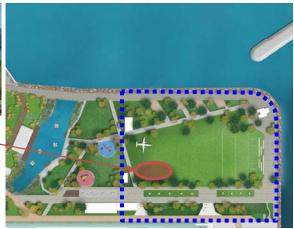
Implementation Arrangement

Quick Win Project

- Strengthen the Aviation Theme in KTRP Phase 1
- Installation of distinctive play facilities for the public to enjoy gliding experience and have a view from the vantage points, as well as bring more vibrancy to the former runway tip



Proposed Location



KTRP Phase 1









*Images for reference only

Thank You