

Harbourfront Commission Task Force on Kai Tak Harbourfront Development

Revitalisation of Tsui Ping River Stage 2 Public Engagement

(Paper No. TFKT 08/2018)
23 May 2018

Content



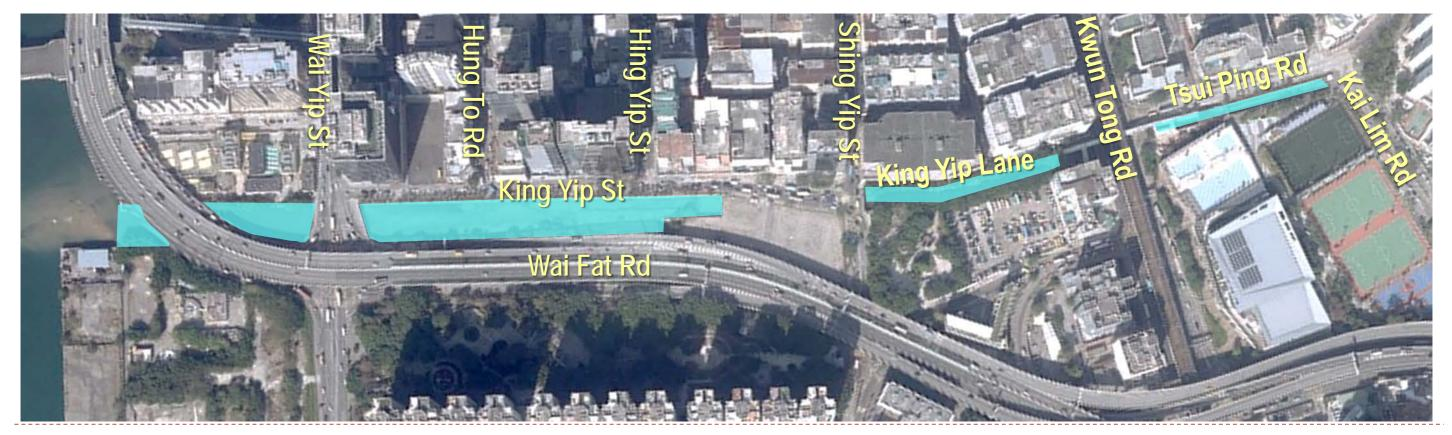
- Project Background
- Project Progress & Public Engagement
- Updated Design Scheme



Revitalise • Connect • Share

Project Background

- To revitalise the existing nullah into a unique river with environmental, ecological and landscaping upgrading
- To enhance walkability and connectivity with the neighbourhood, so as to create synergy and enable the public to enjoy an accessible and green community

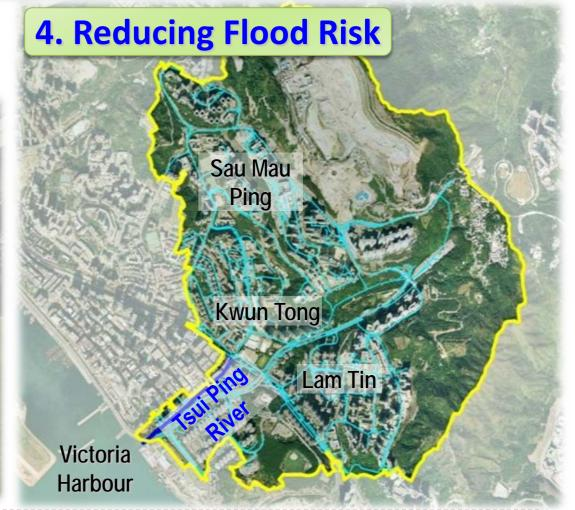


Project Objectives











Project Progress



- Stage 1 Public Engagement Jan to Mar 2017
- Detailed Design Stage commenced in Dec 2017
- Stage 2 Public Engagement May to Jul 2018

Revitalise • Connect • Share

Major Views in Stage 1 PE

- Revitalising the River
- Walkability and Connectivity
- Fostering Public Space

Activities of Stage 2 PE

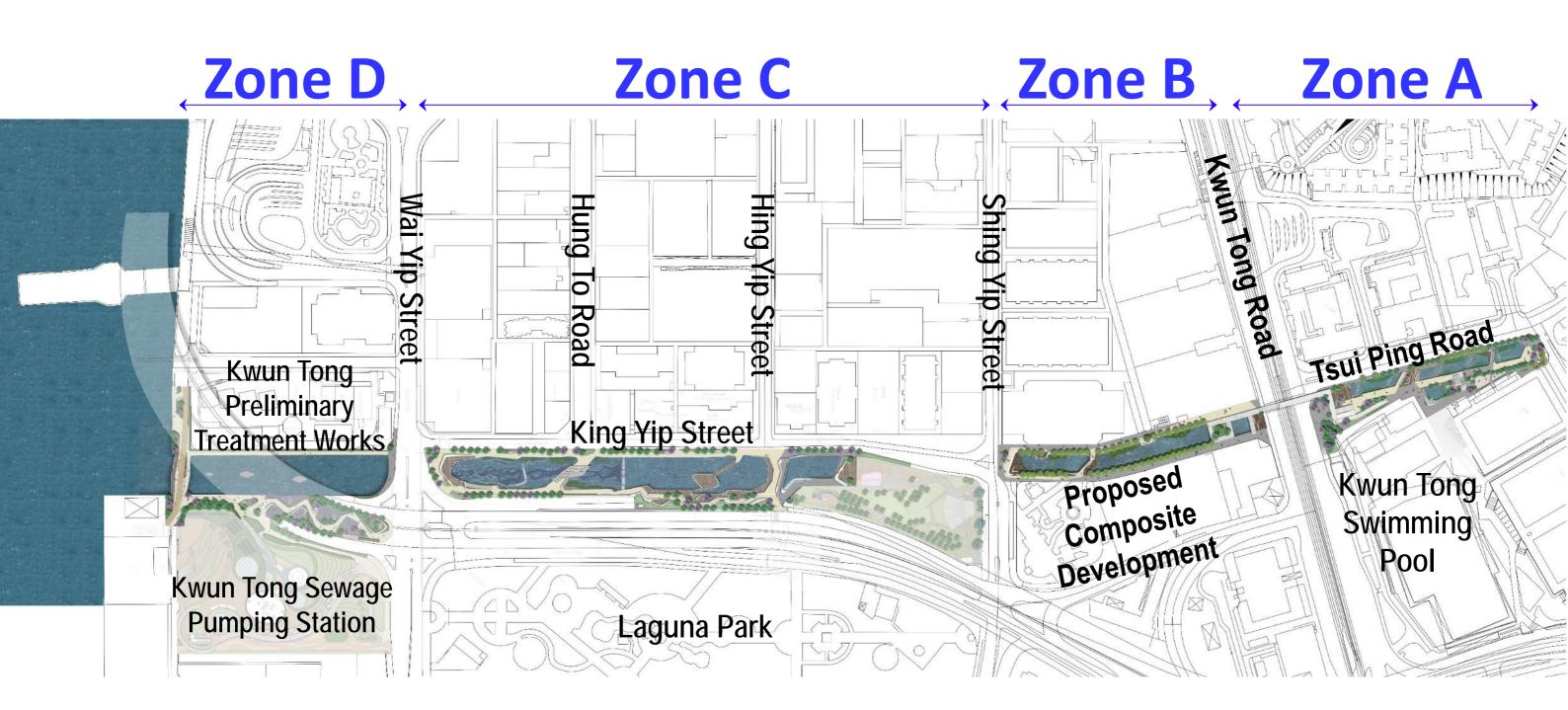


- Stage 2 PE Period (17 May to 16 Jul)
- Consultation with Kwun Tong District Council (17 May)
- Consultation with Task Force on Kai Tak Harbourfront
 Development under Harbourfront Commission (23 May)
- Roving Exhibitions (17 May to 6 Jul)
- Community Workshops
 - Sai Cho Wan Neighbourhood Community Centre (16 Jun)
 - Kwun Tong Community Centre (7 Jul)
- Project Website: www.tsuipingriver.hk



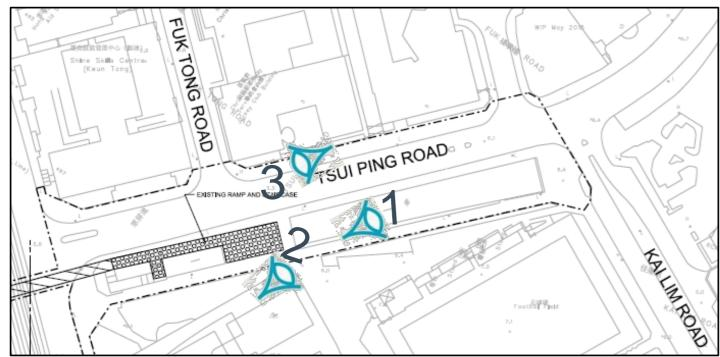
Overall Layout







5

(Between Kai Lim Road to Kwun Tong Road)

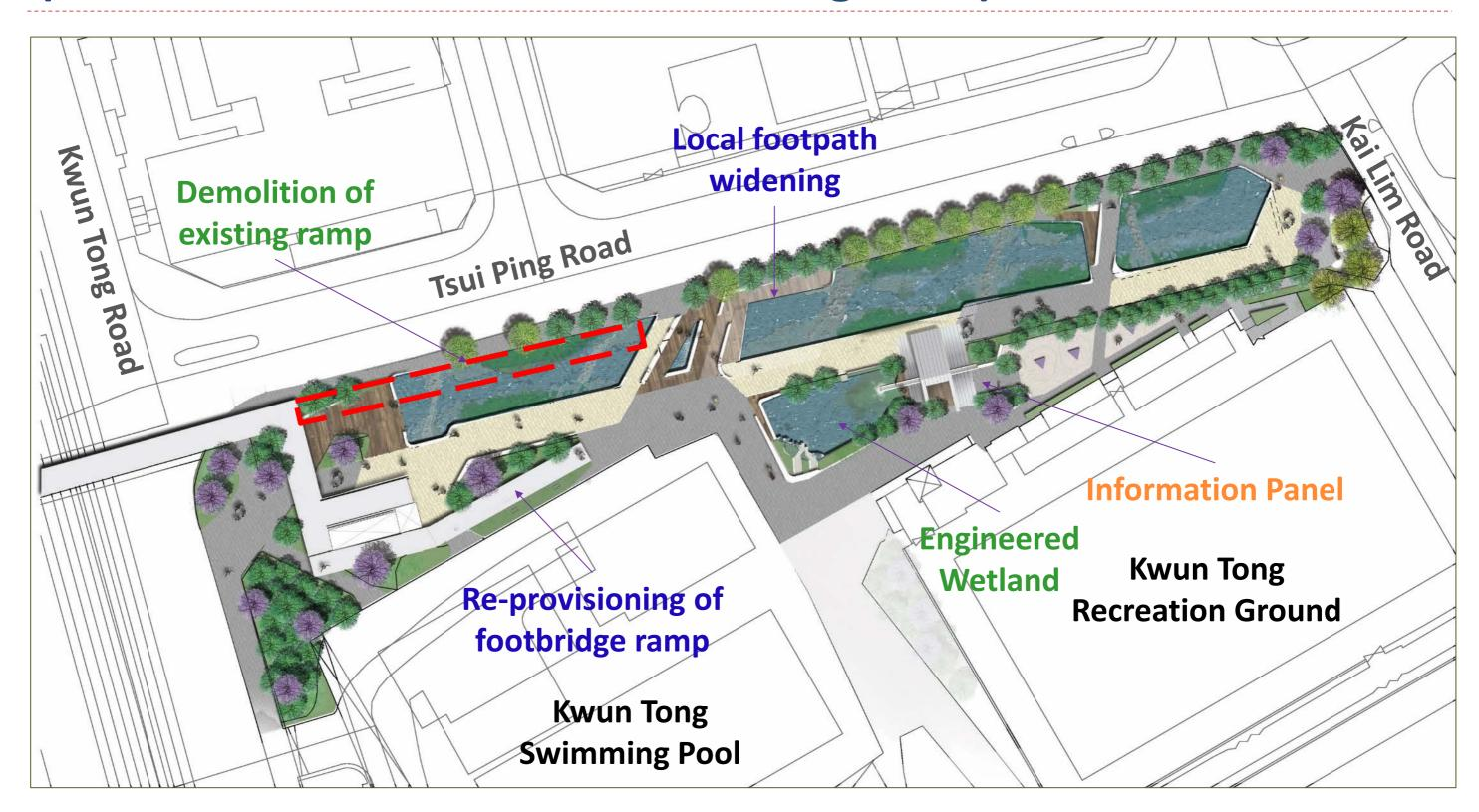








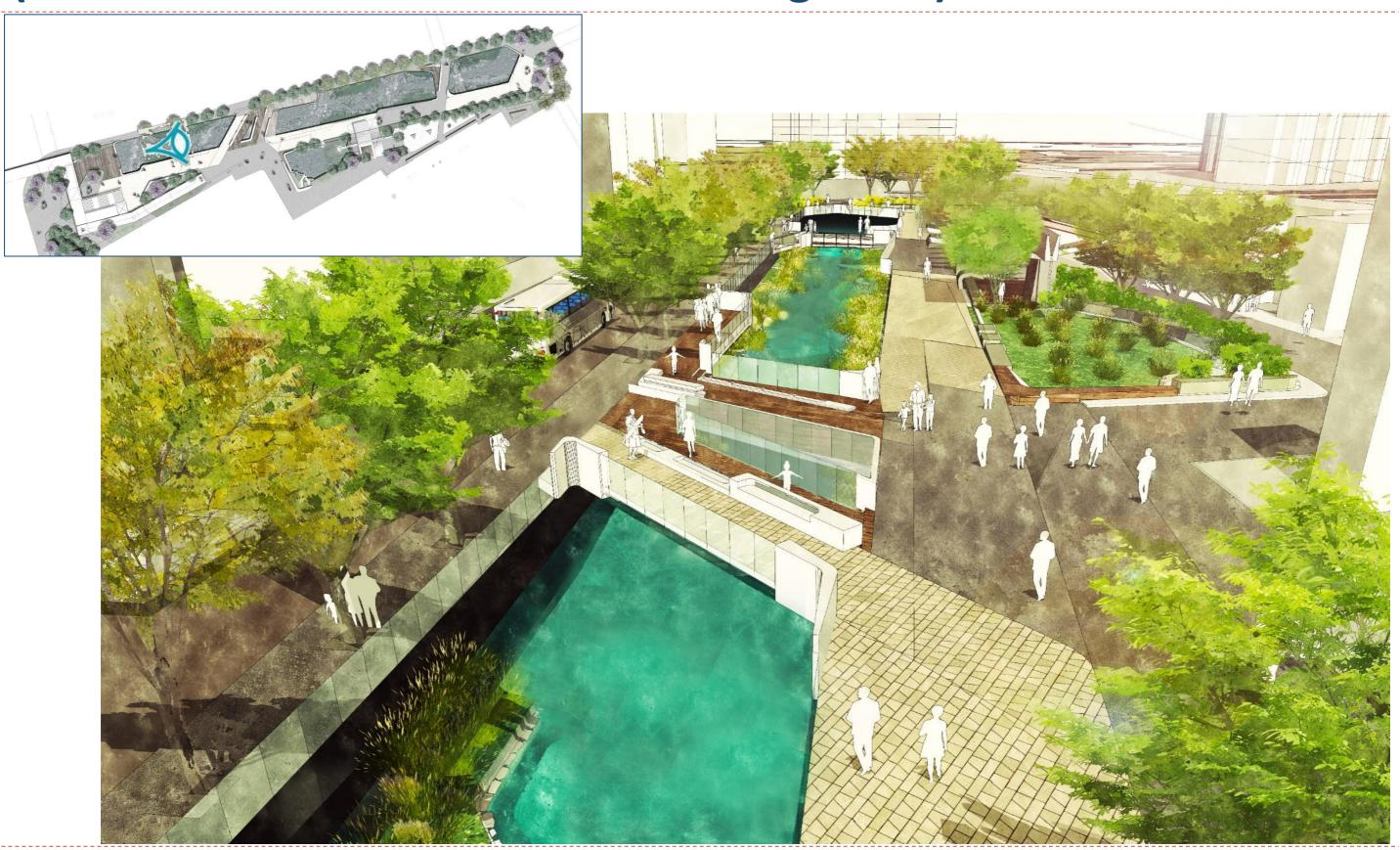
(Between Kai Lim Road to Kwun Tong Road)



(Between Kai Lim Road to Kwun Tong Road)



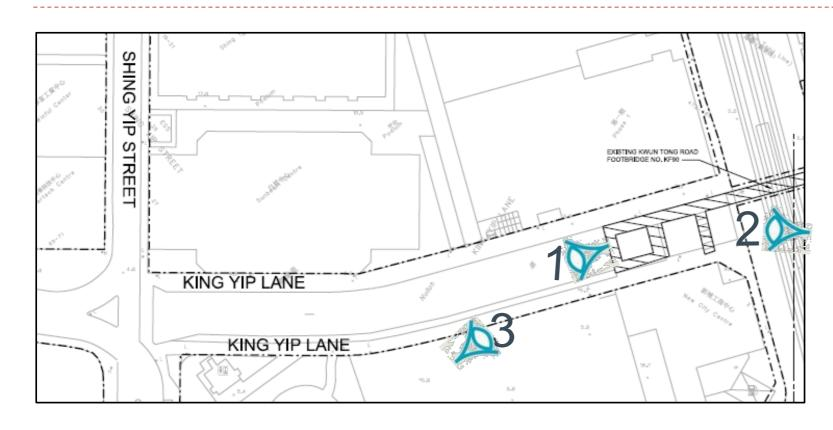
(Between Kai Lim Road to Kwun Tong Road)




Zone B

5

(Between Kwun Tong Road to Shing Yip Street)









Zone B

Revitalise • Connect • Share

(Between Kwun Tong Road to Shing Yip Street)

Kwun To **Kwun Tong Industrial Centre Shing Yip Street** Landscaped **Footbridge** Deck King Yip Lane **Existing** footbridge **Proposed Composite**

Development

Zone B

(Between Kwun Tong Road to Shing Yip Street)




5

(Between Shing Yip Street and Wai Yip Street)












(Between Shing Yip Street and Wai Yip Street)




5

(Between Shing Yip Street and Wai Yip Street)



Revitalise • Connect • Share

(Between Shing Yip Street and Wai Yip Street)






(Between Shing Yip Street and Wai Yip Street)



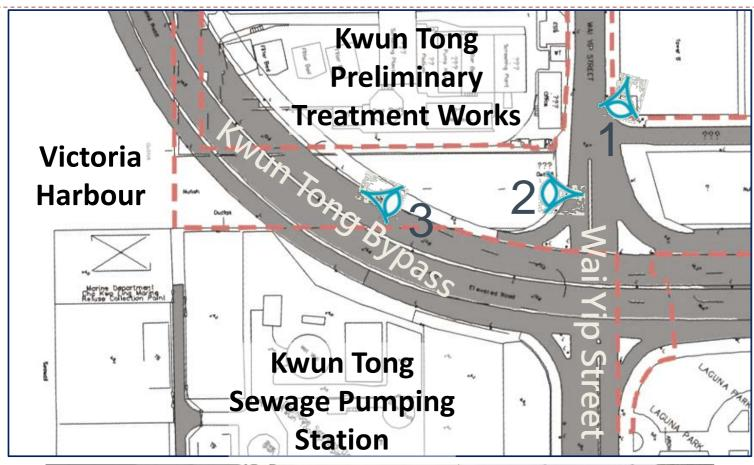
(Between Shing Yip Street and Wai Yip Street)



Zone D

5

(Between Wai Yip Street and Victoria Harbour)



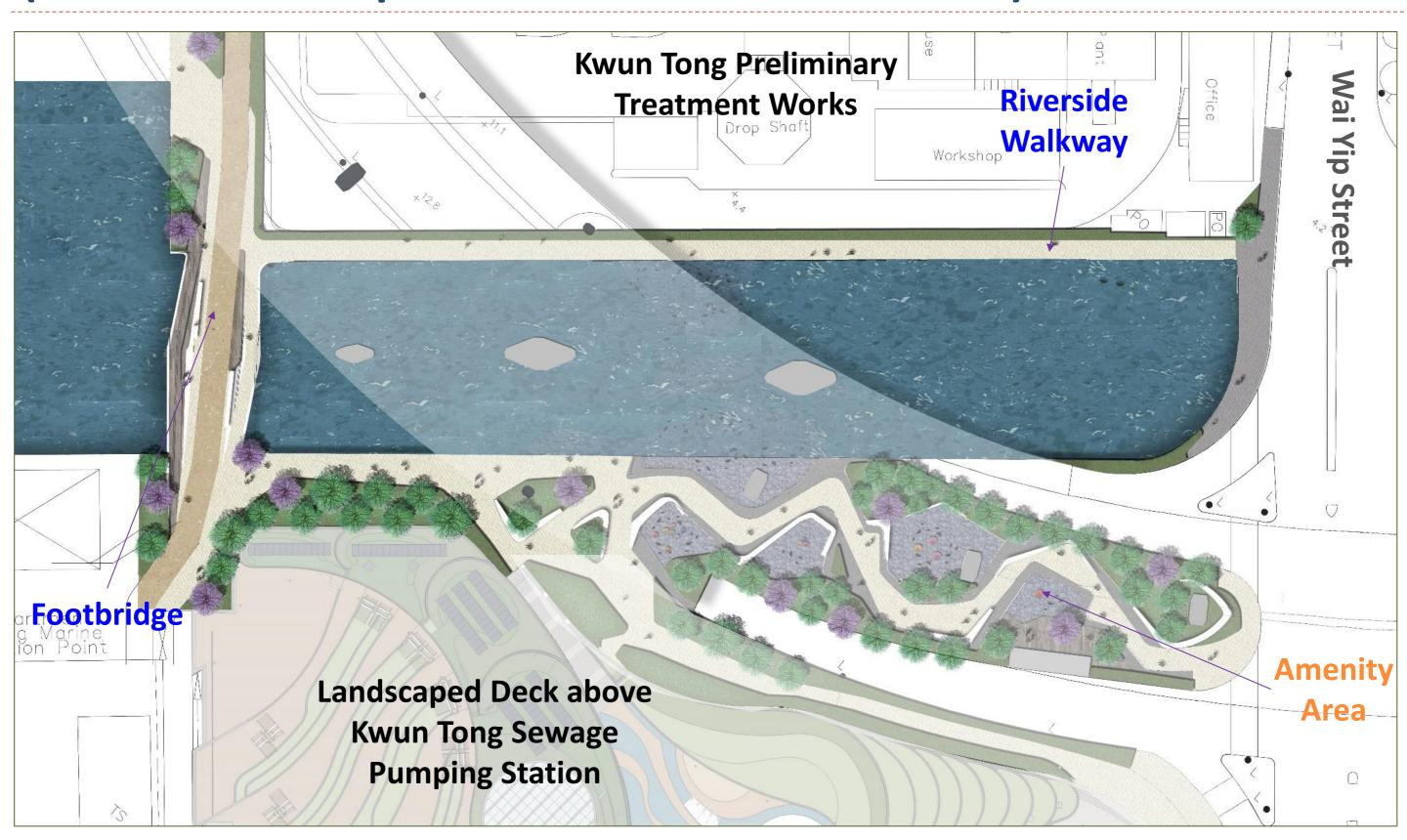




Zone D




(Between Wai Yip Street and Victoria Harbour)



Zone D



(Between Wai Yip Street and Victoria Harbour)



Green River Corridor





