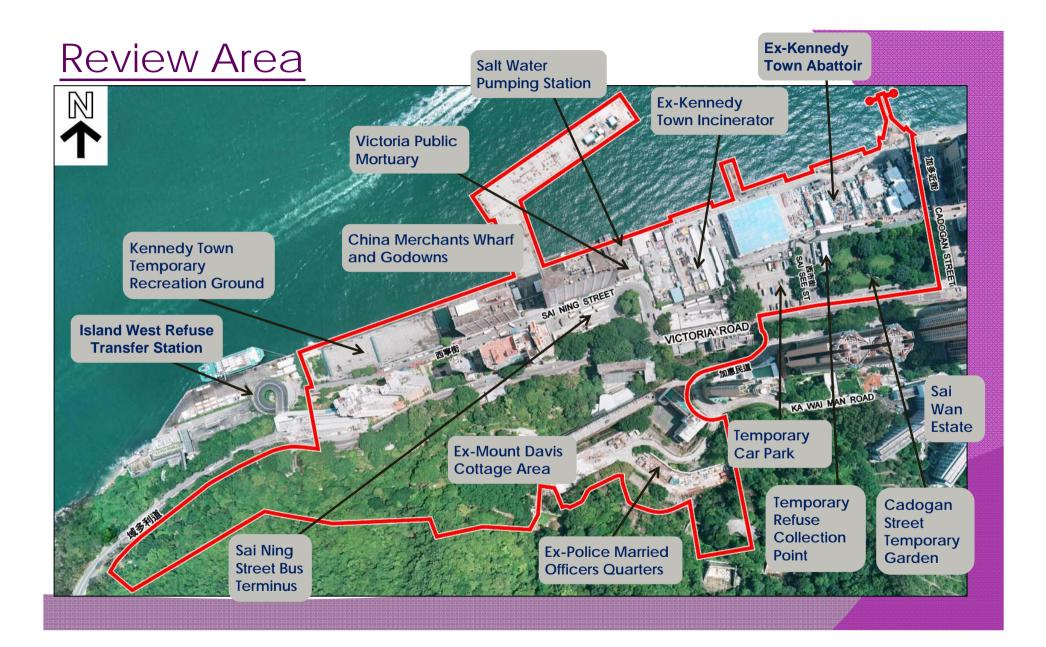
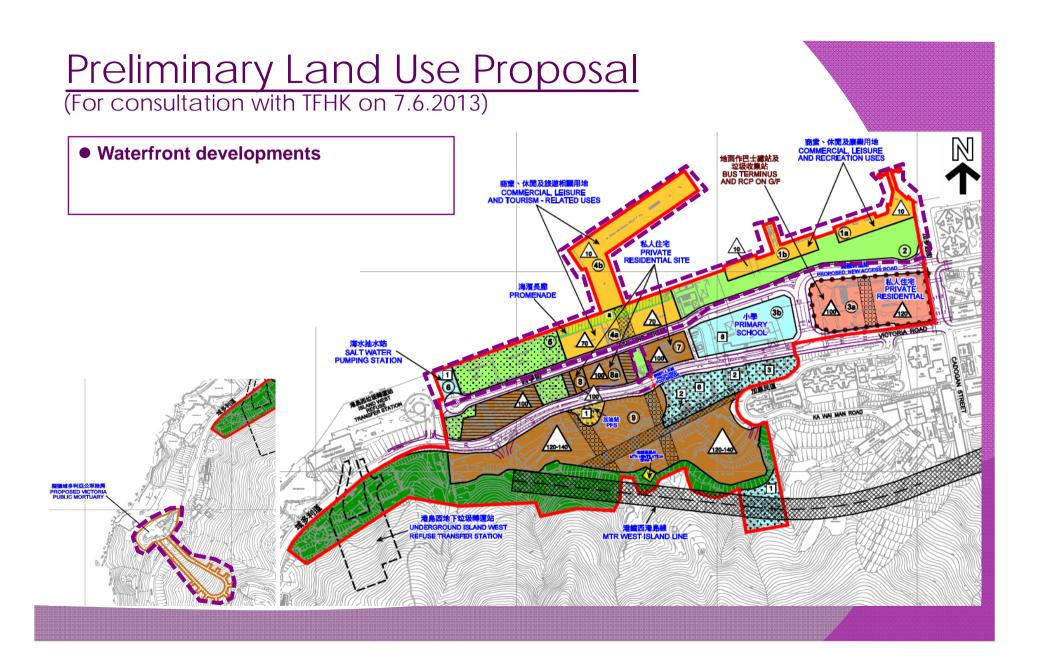
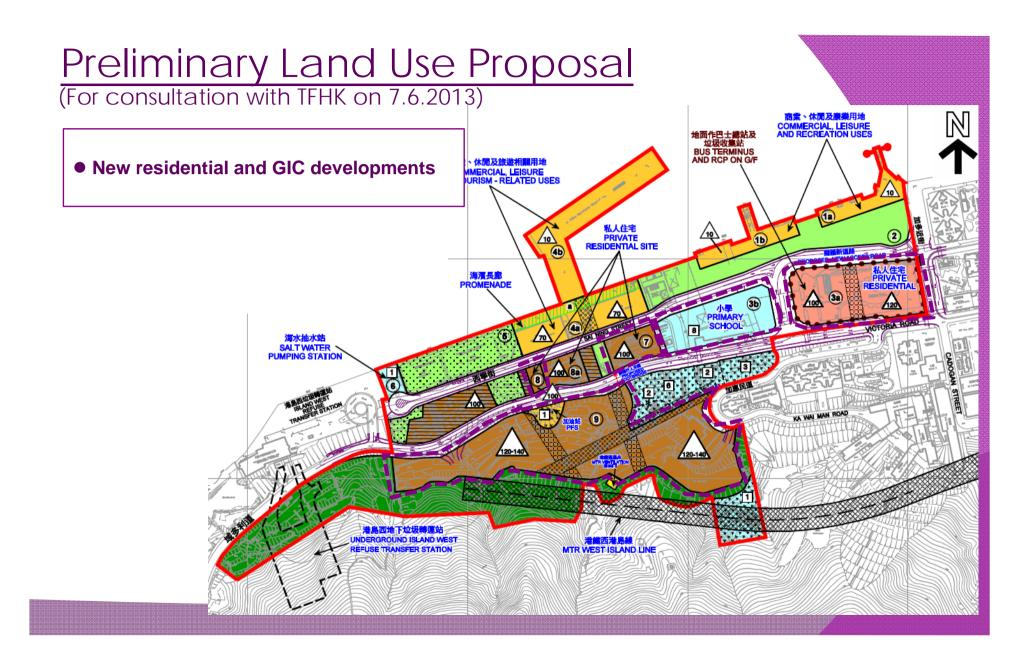
Land Use Review on the Western Part of Kennedy Town

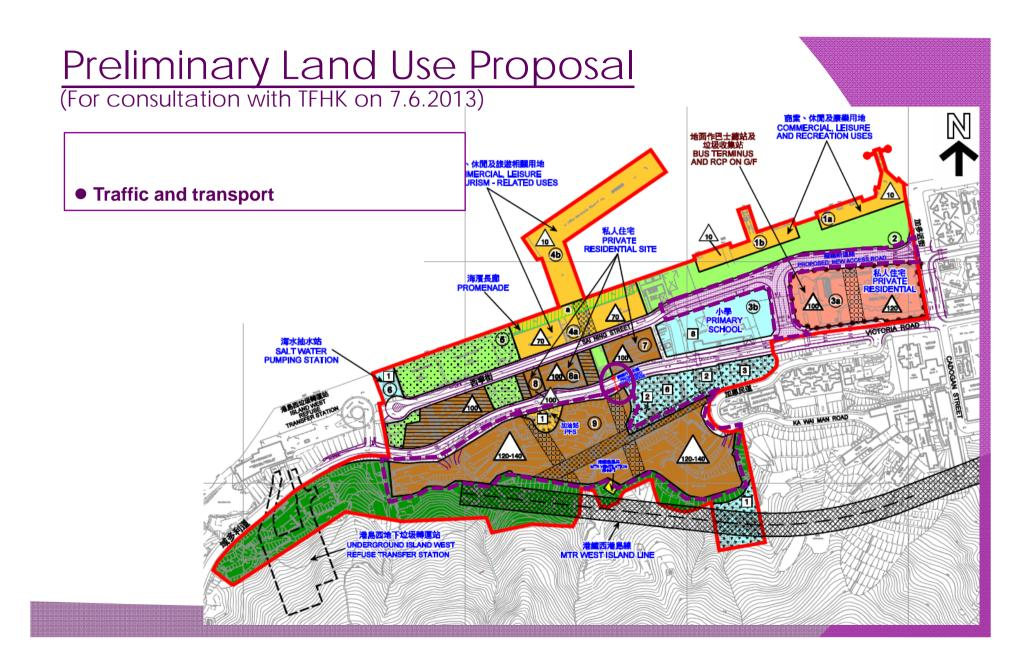
Task Force on Harbourfront Developments on Hong Kong Island 5.5.2015











Views of TFHK on 7.6.2013 (on the Preliminary Land Use Proposal)



Accessibility to the Waterfront

- to enhance pedestrian connectivity;
- to shorten new access road for direct access to the waterfront;
- to consider marine access;

Location and Design of Private Housing Development at Site 3a

- swapping of primary school (Site 3b) with private housing development (Site 3a);
- PTI to be well integrated with the topside residential development;

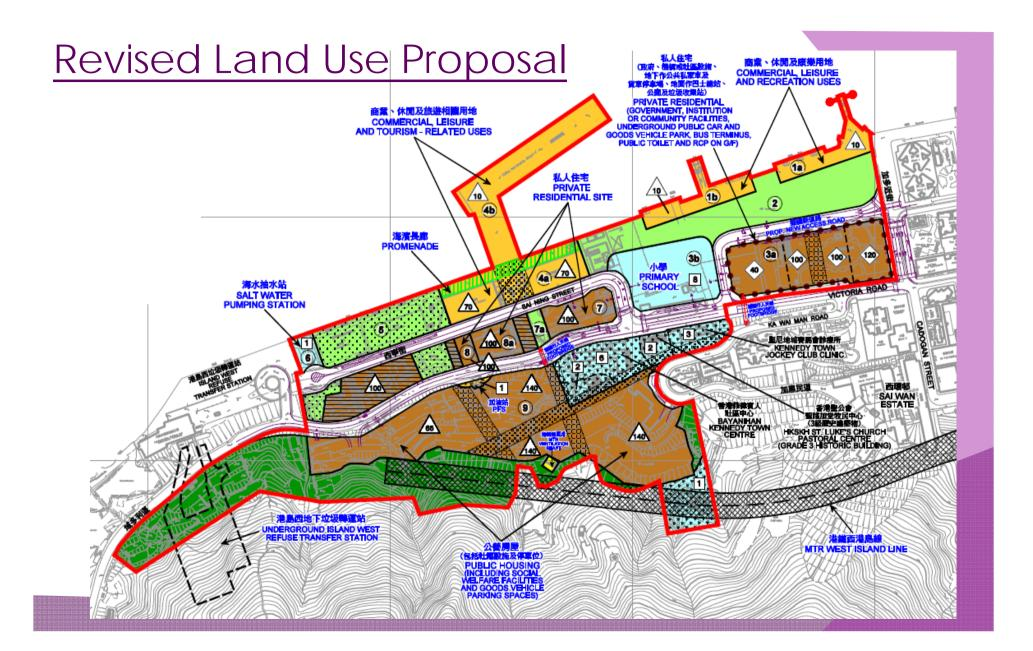
Others

- to retain the arch and foundation stone of the ex-Tung Wah Smallpox Hospital at its current location; and
- to extend tramway to serve new residential developments

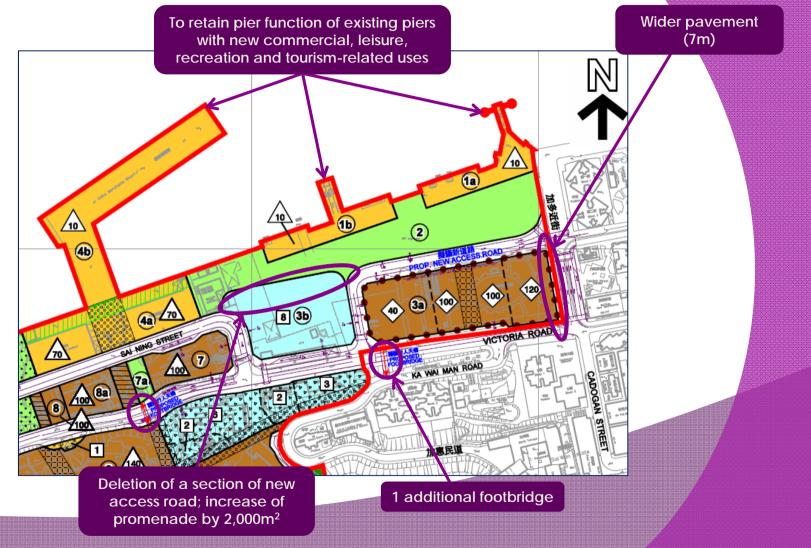


In May and June 2013, PlanD consulted Central & Western District Council and attended two public forums



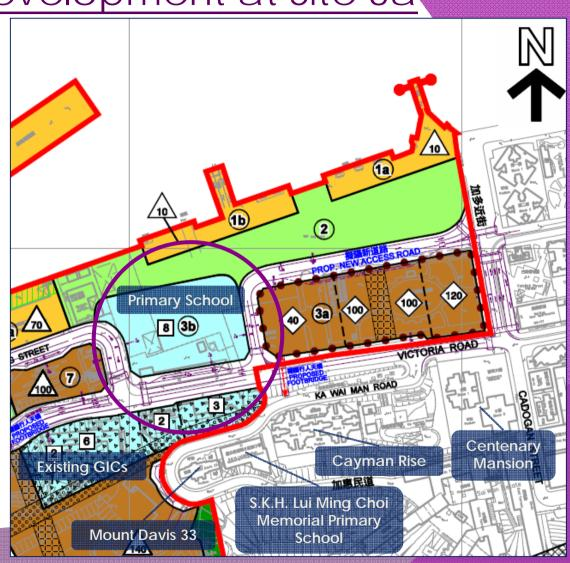


Accessibility to the Waterfront & Open Space



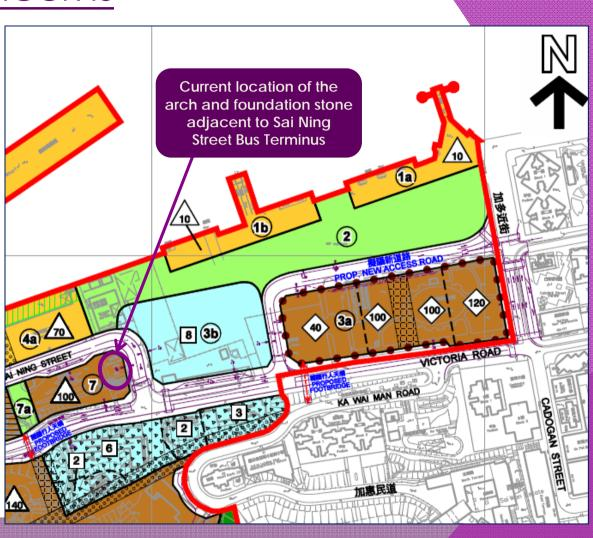
Private Housing Development at Site 3a

- to minimise size of PTI to retain more space for GIC facilities;
- to provide basement carpark for private cars and goods vehicles; and
- 8-storey primary school, together with existing lowrise GIC developments to provide visual break



Other TFHK's Concerns

- Relocation of the arch and foundation stone of the Ex-Tung Wah Smallpox Hospital to waterfront promenade for better setting for conservation
- TD has no plan to extend tramway service



Next Stage

- Corresponding amendments to the Kennedy Town and Mount Davis OZP, together with comments of TFHK, C&WDC, relevant Government departments and public concerns, to be submitted to the Metro Planning Committee (MPC) of the Town Planning Board (TPB) in accordance with the established procedures; and
- If the MPC agrees to the rezoning amendments, the TPB will exhibit the OZP amendments for public inspection under the Town Planning Ordinance for 2 months

Thank you