
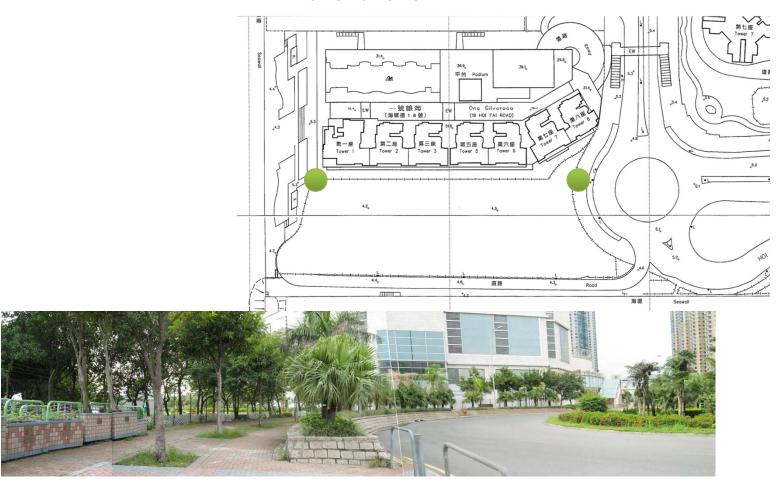




Location

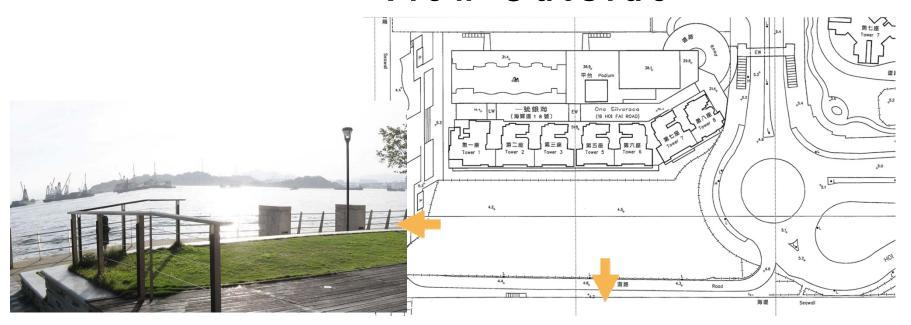


Access





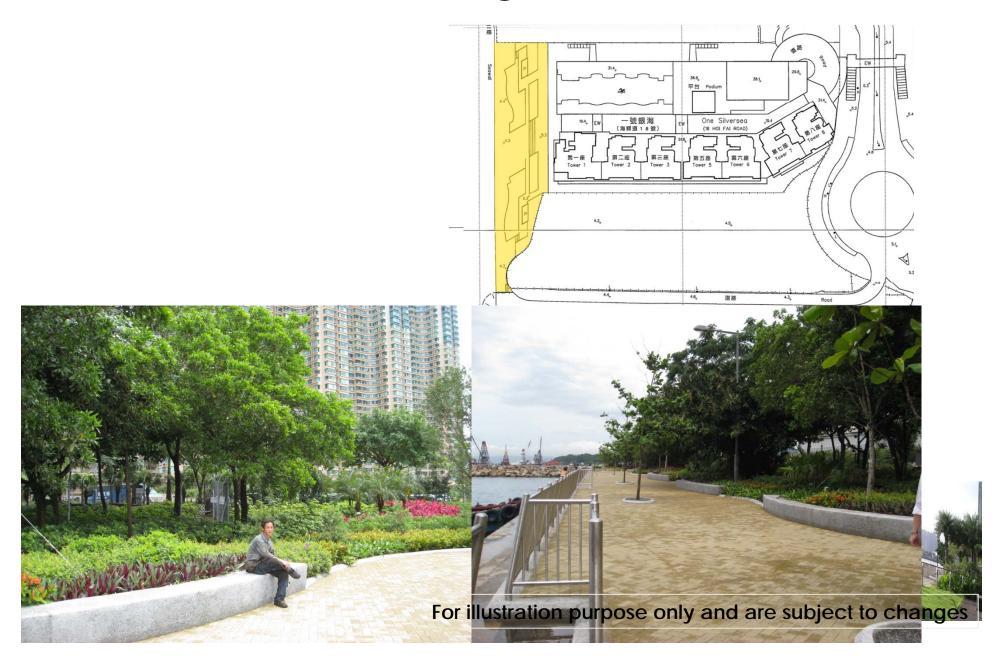
View Outside



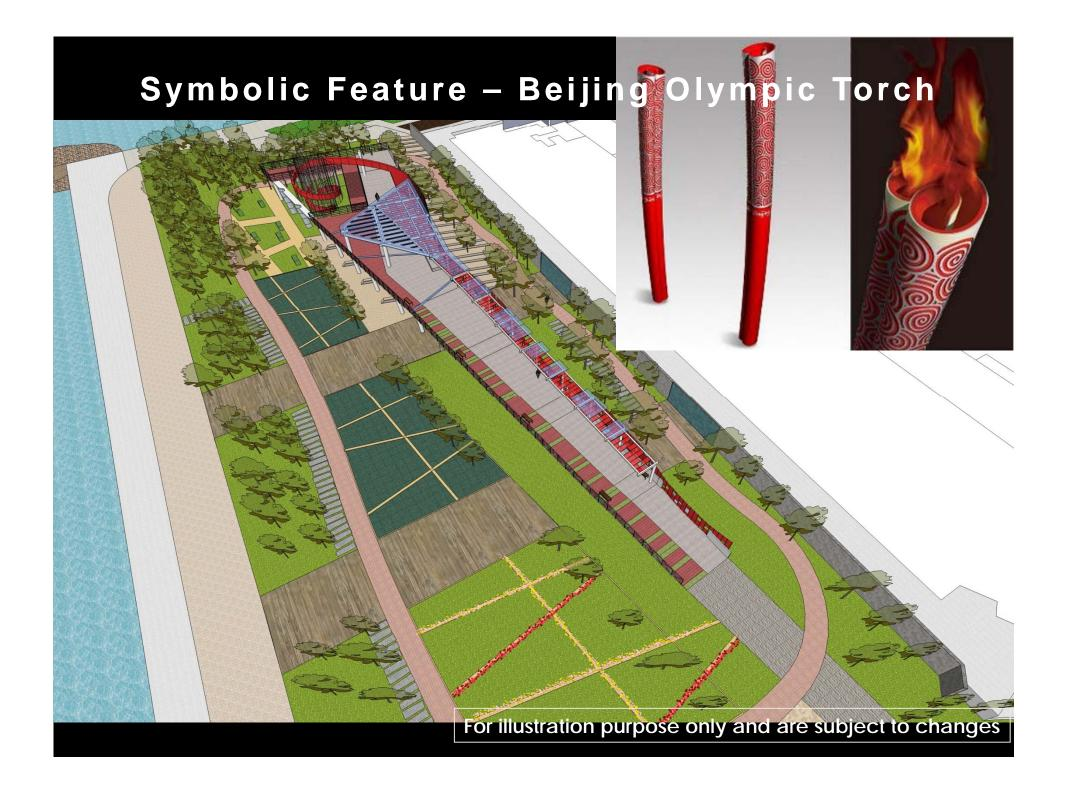




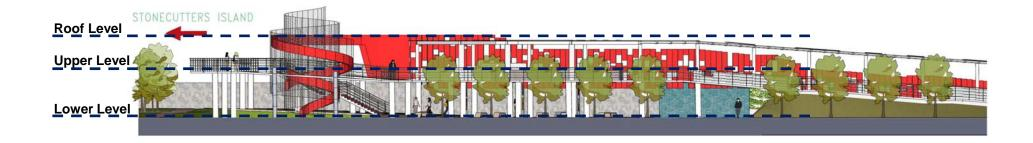
Connection with Existing Promenade



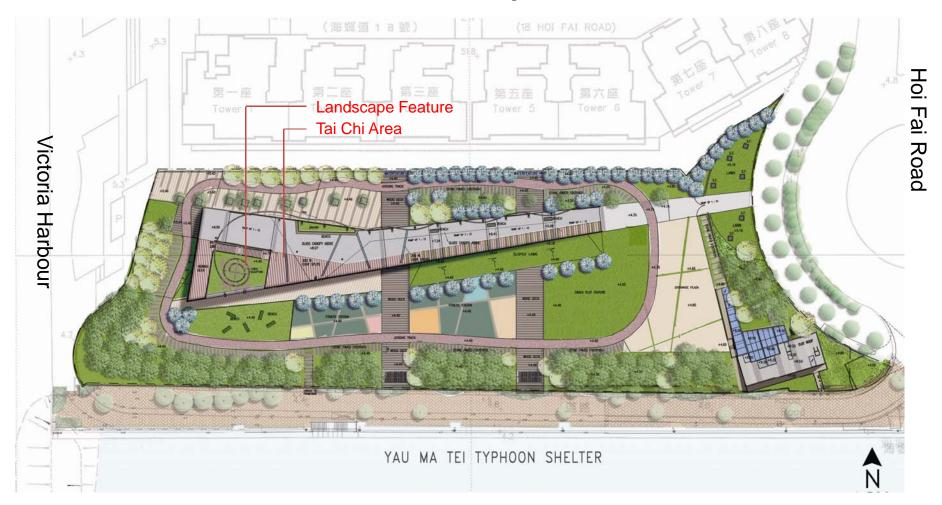




Elevation




Master Layout Plan



Yau Ma Tei Typhoon Shelter

Upper Level



Master Layout Plan



Ya Ma Tei Typhoon Shelter

Roof Design



Lower Level

Lawn














Equestrian Features - Bench







Jogging Track




Landscape Features



Covered Exhibition Space




"Exhibition" Path




Viewing Platform - Sunset View For illustration purpose only and are subject to changes

Viewing Platform – Garden View



Lighting Features



Elevated Deck





South Elevation



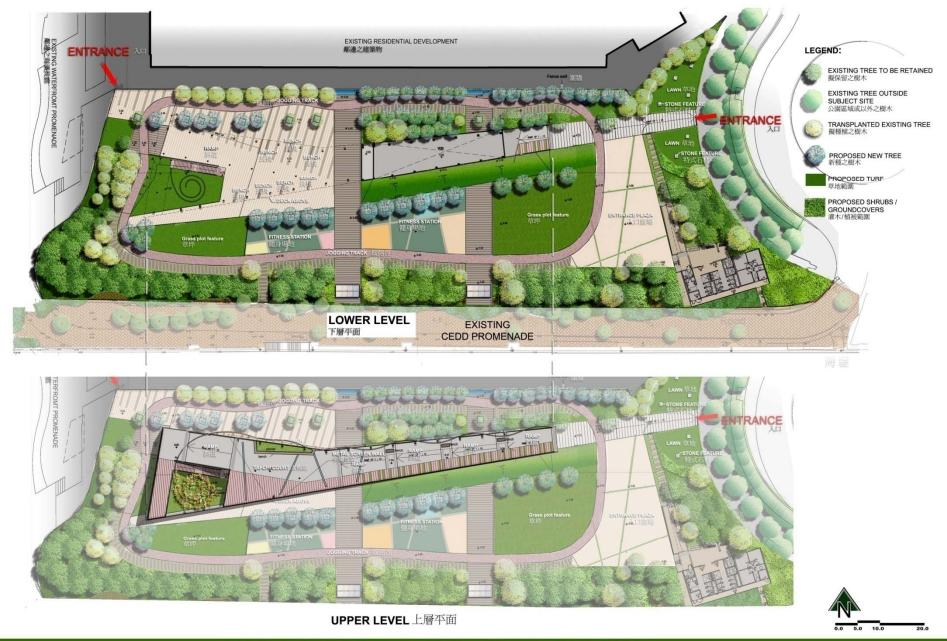
View From Victoria Harbour / Yau Ma Tei Typhoon Shelter

West Elevation



View From Stonecutters Island






LANDSCAPE MASTER PLAN 景觀藍圖 OPEN SPACE AT EX-TAI KOK TSUI BUS TERMINUS



LANDSCAPE PLANTING SCHEME 景觀種植方案 OPEN SPACE AT EX-TAI KOK TSUI BUS TERMINUS

Hedges



ACCESS

HEDGE PLANTING

PARK WITHOUT FENCING

CONCEPTUAL LANDSCAPE IMAGES OPEN SPACE AT EX-TAI KOK TSUI BUS TERMINUS

Thank you

