# Land Use Review on the Western Part of Kennedy Town

Planning and Design Intent of the Waterfront Area

Meeting with the Task Force on Harbourfront Developments on Hong Kong Island 24.11.2015



## Consultations with Members of TFHK in 2015

5.5.2015 - Revised Land Use Proposal



24.8.2015 - Conceptual Design on Waterfront Area

#### <u>Purpose</u>

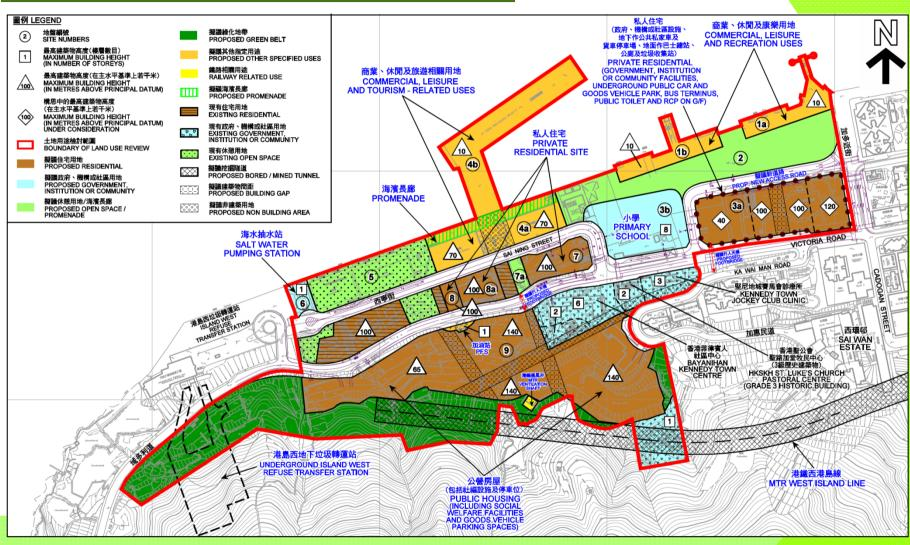


- to further brief Members on planning and design intent of the waterfront area
- to provide conceptual design to illustrate how the Harbour Planning Principles could be applied

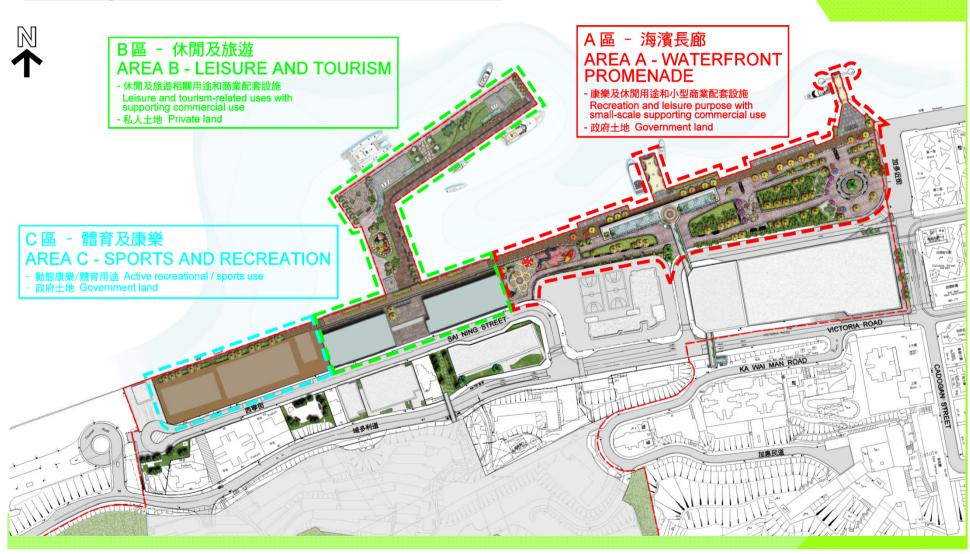
#### Planning and Design Intent

- to bring people to the harbour and harbour to the people
- to maintain and enhance visual access to the harbourfront
- to create a quality, vibrant and accessible harbourfront
- to enhance the harbour as a unique attraction

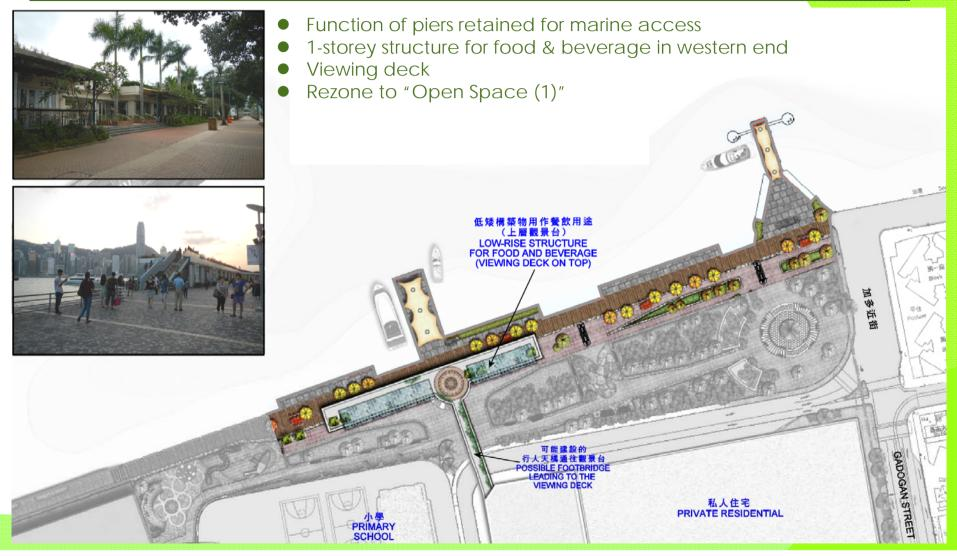
#### Revised Land Use Proposal



### 3 Key Waterfront Themes



## Area A - Waterfront Promenade (Pier Portion)



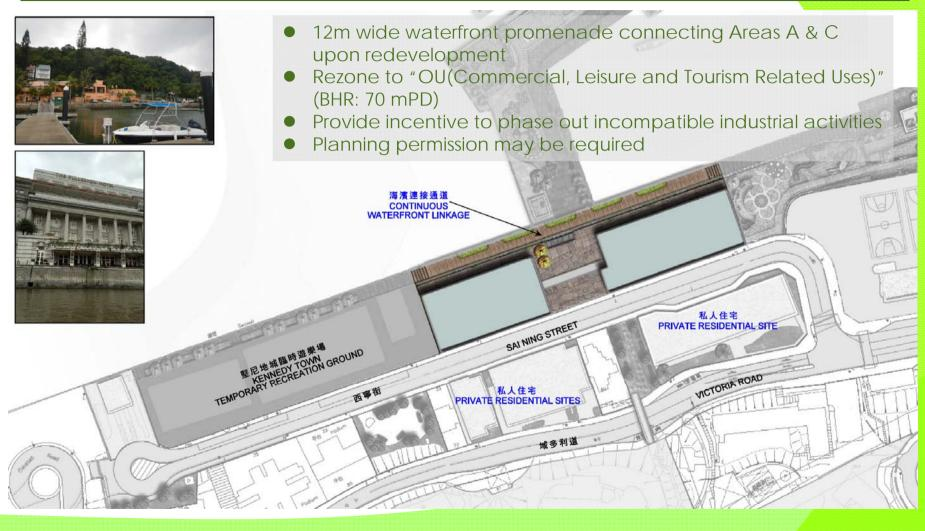
## Area A - Waterfront Promenade (Park Portion)



## Area B - Leisure & Tourism(Pier Portion)



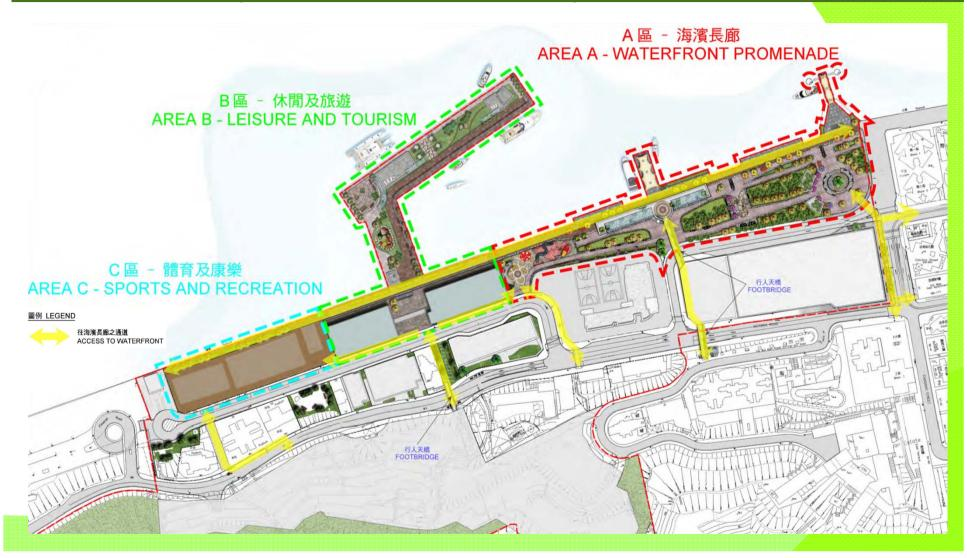
## Area B - Leisure & Tourism(Warehouse Portion)



## Area C - Sports and Recreation



## Connectivity and Accessibility to Waterfront Area



### <u>Implementation</u>

- Findings of Land Use Review, together with comments from the TFHK and public, to be submitted to TPB for OZP amendments
- If proposed zoning is agreed by TPB:
  - Areas A and C would be developed/maintained by relevant Government departments
  - Area B would be implemented through private initiative
- Design concepts serve as reference for project planning and implementation
- Project proponents would be encouraged to consult HC at early design stage

## Thank you